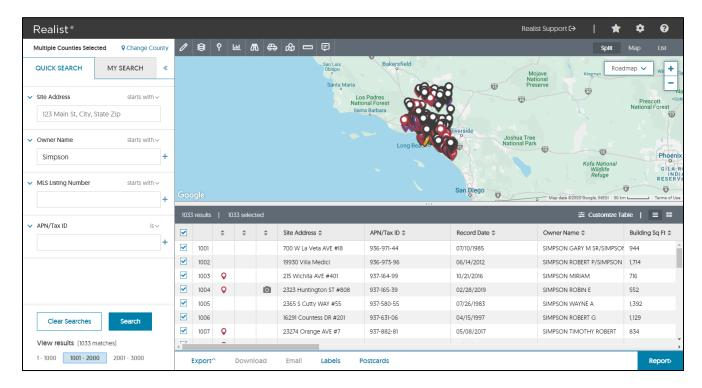
Realist[®] - The New Modern Realist User Interface

The launch of the new Realist 2020 platform is just around the corner! This updated Flash-free Realist environment sports a responsive and modern user interface while maintaining a familiarity which makes it easy to learn and use. We have included several NEW features we think you'll really like!

Let's take a brief tour of some of those new features.

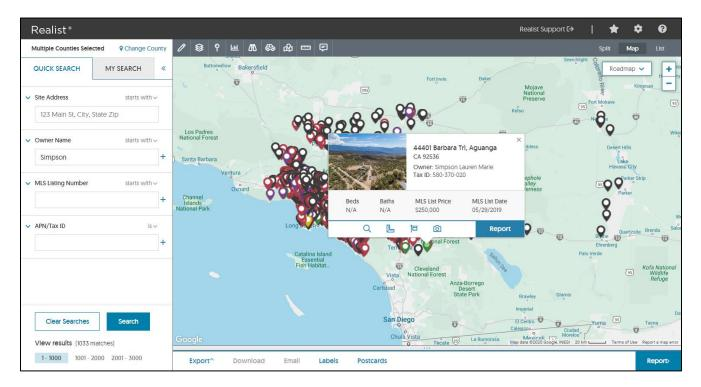
When you conduct a search, the **View Results** field will display the number matches. The View Results is a count-on-thefly feature which is updated as search criteria is added, even before the search button is clicked. The View Results maxes out at 10,000 matches.

Realist*		Realist Support 🕞 🚖 🍄 🔞
Multiple Counties Selected Q Change County	2 8 9 Ш 66 66 00 00 00	Split Map List
QUICK SEARCH MY SEARCH «	poc Solvang Palmdale Victorville	Chambless Desert HII -
✓ Site Address starts with √	ten Santa Barbara Hesperia	Lake Havasu City
123 Main St, City, State Zip	Ventura National Forest	Sheephole Parker Strip Valley (93) Wildemess Parker
✓ Owner Name starts with √	Islands National Park	
Simpson Jon +	Long Beacho Irvine Ber	alm Springs Joshua Tree National Park San Indio anardino La Ounta Bythe Quartzsite B Bythe Difference B
✓ MLS Listing Number starts with ✓	Catalina Island	nal Forest Ehrenberg Palo Verde
+	Google Essential	Map data @2020 Google, INEGI 20 km Land Terms of Use Report a map error
✓ APN/Tax ID is ✓	0 results 0 selected	쵸 Customize Table
+	✓ ‡ ‡ Site Address ‡ APN/Tax ID ‡ Record	rd Date \$ Owner Name \$ Building Sq Ft \$
·		
Clear Searches Search		
(View results (3 matches)		•
1 - 1000 1001 - 2000 2001 - 3000	Export^ Download Email Labels Postcards	Report

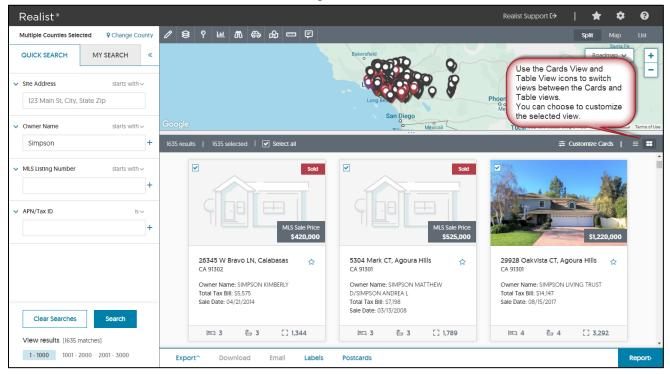


Realist can now display results for up to **3000** records! Results display will be in sections of 1000 records at a time.

All returned results will be displayed on the map. We've color coded the map pins to indicate the listing status when available. Green pins indicate an Active listing. Red pins indicate a Sold listing. Yellow indicates a Pending Sale. Purple indicate an Expired listing. The map pin will be Black if there is no associated listing activity on the property record.



We've added a new **Cards** view; a quick thumbnail view that displays a photo and a few fields of key info for each property. Use the Cards View and Table View icons to switch between the Card and Table views. You can click to Customize the selected view to add, remove, and rearrange fields.



While you're in the Card view you can also take advantage of the new **Favorites** feature. Click the star on the card view to add any property from any search to your saved favorites. Access your saved favorite properties at any time by clicking on the star icon in the upper right of any Realist screen.

Realist*			Realist Support 🕞 📔 🧩 😨
The property has been added to saved pr	operty page.		
QUICK SEARCH MY SEARCH «		Bakersfield	Access your saved favorite properties at any time by clicking on the star icon in the upper right
Site Address starts with ~			of any Realist screen.
123 Main St, City, State Zip		Long Bea	Phoenix O o Mesa Gila National Forest
✓ Owner Name starts with ✓	Google	San Diego Mexicali	TUCS: Map data @2020 Google, INEGI 100 km LES Terms of
Simpson +	1635 results 1635 selected 🗹 Select all		幸 Customize Cards ≡ 👪
 ➤ MLS Listing Number starts with ~ + → APN/Tax ID is ~ + 	Sold MLS Sale Price \$420,000	Click the star on the card view to add any property from any search to your saved favorites. MLS Sale Price \$525,000	51,220,000
Clear Searches Search	26345 W Bravo LN, Calabasas 😭 CA 91302 Owner Name: SIMPSON KIMBERLY Total Tax Bill: 55,575 Sale Date: 04/21/2014	5304 Mark CT, Agoura Hills ☆ CA 91301 Owner Name: SIMPSON MATTHEW D/SIMPSON ANDREA L Total Tax Bill: 57.198 Sale Date: 03/13/2008	29928 OakVIsta CT, Agoura Hills CA 91301 Owner Name: SIMPSON LIVING TRUST Total Tax BIII: \$14,147 Sale Date: 08/15/2017
View results (1635 matches)	1,344 🕒 3	(의 3 🕒 3 [] 1,789	(의 4 🕒 4 [] 3,292
1 - 1000 1001 - 2000 2001 - 3000	Export^ Download Email Labels	Postcards	Report

www.realist.com

Copyright © 2020 CoreLogic. All Rights Reserved. REALIST is a registered trademark by CoreLogic, Inc.

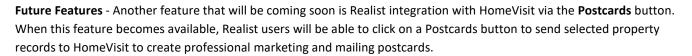
Page 3

On the property detail report you'll see the new **Sell Score Indicator** graph which is a result of complex predictive algorithms used to determine the relative likelihood a property will be listed for sale in the next 6 months.

F	Realist * Realist Support C+					🦿	\$	8	
<	Back								
*	PROPERTY DETAILS		1000000	And the second second	ASSESSMENT	TECHNICIAN	(Articipac)	-	
-	(2000) Harringer B. Mitrostila, CV (2100) 4000 (144) Ingelie: Source)						X (Customize	View
	✓ SELL SCORE INDIC	ATOR					Value as of: 0	1/17/2020	
	0 57 Rating: M	71 oderate		 Very High (831 - 1000) High (625 - 830) Moderate (502 - 624) Low (354 - 501) Very Low (0 - 353) 					
	The Sell Score indicates the Properties with a Very High Properties with a Moderate Properties with a Very Low 1	Sell Score (831+) represent th to High Sell Score (502-830)	ne top 5% of propertion are more likely to sell	es most likely to sell and are 2.6 times mo I than the average property.	ore likely to sell than the aver	age property.			

This new user interface is mobile responsive, so regardless the device you use, Realist goes with you wherever you go!

	×	🔳 📚 REALIST	
nge, CA	♥ Change County	🕅 Map	== List
QUICK SEARCH	MY SEARCH		₼ ⇔
F My Search Name	~	(163)	HEIGHTS Roadman
	뜅 Save	11	non SI
Zip code	starts with ~	1169 Williamson Av CA 92833	e, Fullerton
12345	+		Owner: Monica Ribeiro
			Tax ID: 95472-38262
City	is ~		
New York	+	Beds Baths 3 2	Sale Price Sale Date \$2,560 10/06/2017
Anaheim	Û	Q Bm to	ি Report
Foreclosure stage		m - Our Dies	
Selectione	~	Embarcadaro	28th St
Succession	•	Marina Park South	lilton on Imperial Ave
Foreclosure Auction Date	in between \sim	lar St	LOGAN
Distance of Color	in	55	BARRIO LOG
Clear Searches	Search	Coronado Bridge	ers Applied



Realist®		Realist Support 🕬 📔 🛊 😧
Multiple Counties Selected Q Change County	1 8 9 4 6 6 6 5 5	Split Map List
QUICK SEARCH MY SEARCH «	Batersfield	Roadmap V +
✓ Site Address starts with ∨		FORT APACHE RESERVATION
123 Main St, City, State Zip	Long Bea	Phoenix RESERVATION O o Gila National Mesa Forest
✓ Owner Name starts with ∨	Google Postcards X	Tucs: Mep data @2020 Google, INEGI 1100 km
Simpson +	1635 result	幸 Customize Cards ≡ 👪
MLS Listing Number starts with + APN/Tax ID is +	Please select your address preference and click on Proceed to start your Postcard configuration. Choose the address type Current Homeowner's Address Current Resident's Address	L 51,220,000
Clear Searches Search View results (1635 matches)	CA 91302 Owner Name: SIN Total Tax Bill: 55. Sale Date: 04/21/ Sale Date: 04/21/ Sal	29928 Oakvista CT, Agoura Hills ★ CA 91301 Owner Name: SIMPSON LIVING TRUST Total Tax Bill: S14,147 Sale Date: 08/15/2017
1 - 1000 1001 - 2000 2001 - 3000	Export^ Download Email Labels Postcards	Report

All these features and more will be at your fingertips with the new and improved Realist®!